

CEO REPORT

Atlanta
BeltLine, Inc.

Board of

Directors

Meeting

June 8, 2022











ATLANTA BELTLINE VISION





ARTS & CULTURE

Atlanta BeltLine Lantern Parade on the Westside Trail: estimated 18,000-22,000











ARTS & CULTURE

Call for next year's artists closes June 13

This year's exhibition continues through the end of June










NORTHEAST TRAIL

- Trail closedJune 1 forconstruction
- Submitted application via City of Atlanta for \$70 million federal Mega grant





BELTLINE MARKETPLACE

- Accelerator training program starting in June
- Businesses launching on the trails in July

beltline.org/ marketplace










PARKSIDE GRAND OPENING

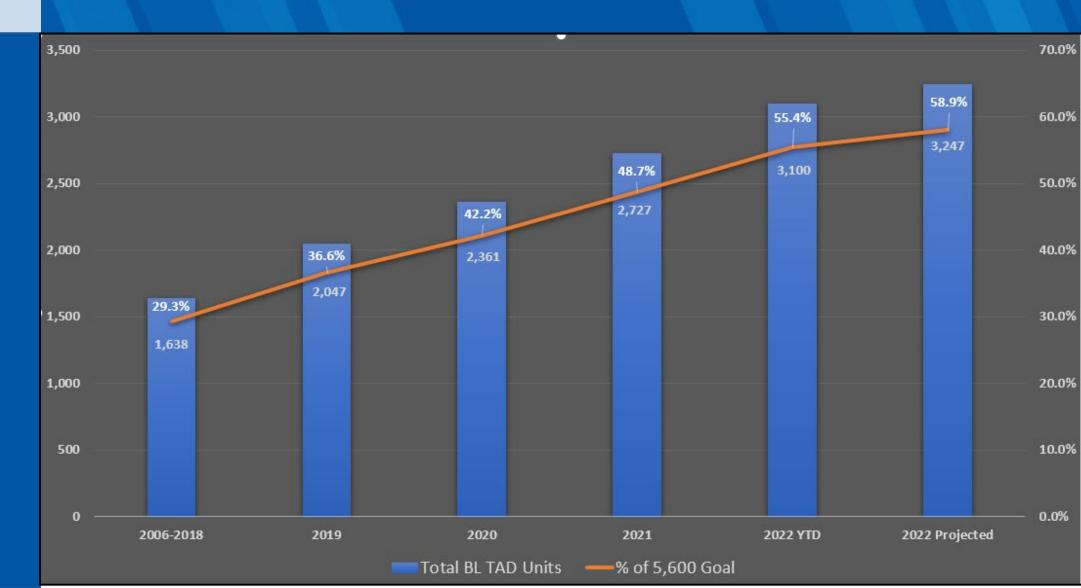
Ribbon cutting took placeJune 1





ANNUAL HOUSING GOAL

- 373 affordable units created / preserved out of 320 annual goal
- Surpassed50% of overall housing goal





AFFORDABLE HOUSING

AFFORDABLE UNITS CREATED/PRESERVED

TAD and Planning Area boundaries are represented here for illustrative purposes only.

For precise boundary lines, please visit:

beltline.org/map

CHART LEGEND >>

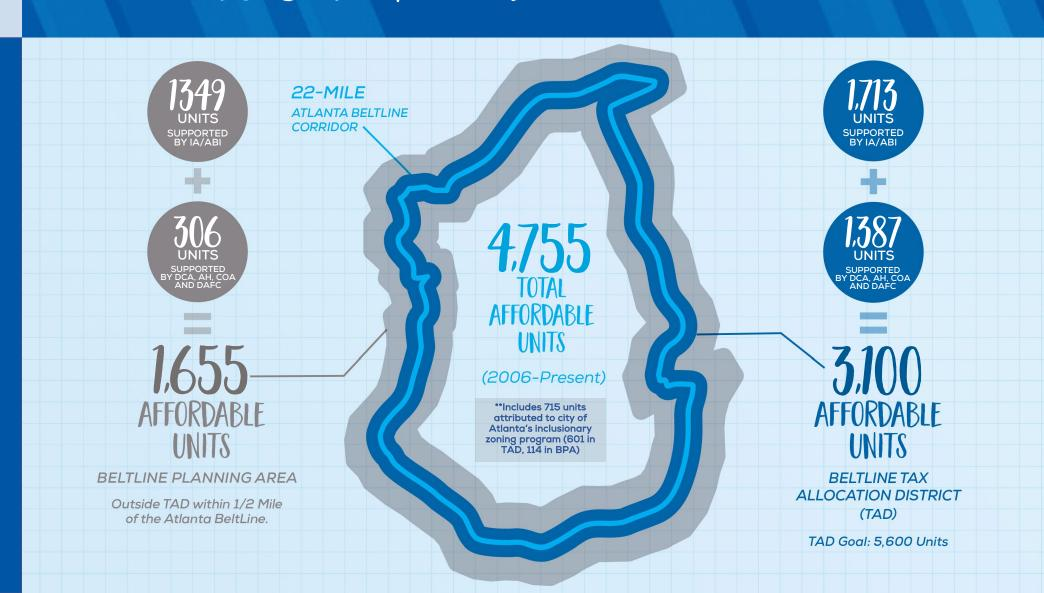
ABI Atlanta BeltLine
AH Atlanta Housing
COA City of Atlanta

DAFC Development Authority of Fulton County

DCA Department of Community

Affairs

IA Invest Atlanta





HOUSING AFFORDABILITY: TAD SCORECARD

5,600
Affordable
Units
CITY COUNCIL'S 2005 GOAL
FOR TAD

3,100
Affordable
Units
CURRENTLY CREATED OR
PRESERVED IN TAD
(as of Jan. 2022)

2,500 Affordable Units

BALANCE OF UNITS THAT MUST BE CREATED OR PRESERVED IN THE TAD BY 2030



AFFORDABLE HOUSING PIPELINE



Pipeline In TAD

In BPA 🔺



Atlanta BeltLine, Inc. (ABI) Controlled Property



Atlanta BeltLine Trail Corridor



Atlanta BeltLine Tax Allocation District (TAD)

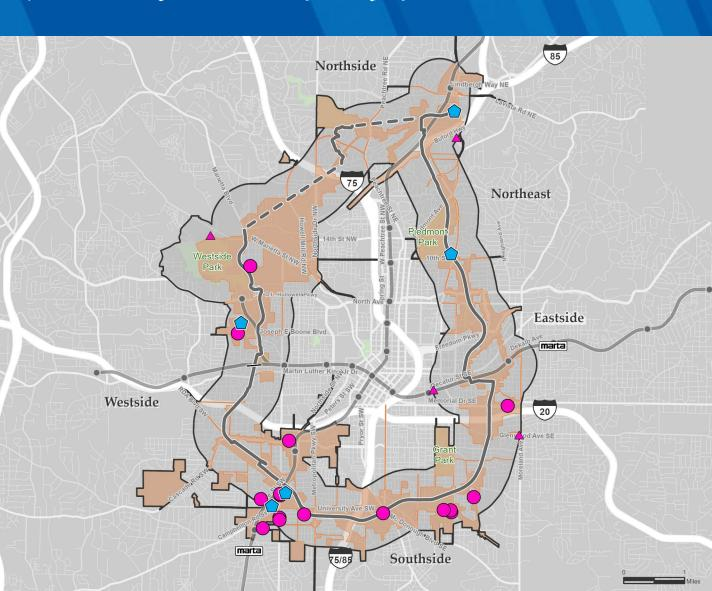


Atlanta BeltLine Planning Area (BPA)

- Affordable housing pipeline locations include developments supported by partners including IA, DCA, AH, COA and DAFC
- · All ABI controlled properties are within the TAD

Atlanta BeltLine **Affordable Housing Pipeline** Updated: February 2022

Map created by ABI GIS • February 23, 2022 • GIS\Projects\HPD





QUESTIONS?

